United States Department of the Interior National Park Service

National Register of Historic Places Continuation Sheet

Section number Page			
SUPPLEMENTARY LISTING RECORD			
NRIS Reference Number: 00000833 Date Listed: 8/11/00			
Hartford Electric Light Company Maple Avenue Sub-Station Hartford CT Property Name County State			
N/A Multiple Name			
This property is listed in the National Register of Historic Places in accordance with the attached nomination documentation subject to the following exceptions, exclusions, or amendments, notwithstanding the National Park Service certification included in the nomination documentation.			
Signature of the Keeper Date of Action			
Amended Items in Nomination:			
8. Criteria			
Criterion A is not justified and has been deleted.			
This information was confirmed with John Herzan, National Register Coordinator, CTSHPO, by telephone.			
DISTRIBUTION: National Register property file Nominating Authority (without attachment)			

833

Hartford Electric Light Company Maple Avenue Sub-Station Hartford, CT

United States Department of the Interior	National Register of F	Page 1 Historic Places Registration Form
		RECEIVED 2280
		JOH 27
1. Name of Property		NAT REGISTER C' L'ISTORIC P NATIONAL PARK SERVICI
historic name Hartford Electric Light Company	y Maple Avenue Sub-Station	NATIONAL PAGA SERVICE
other names/site number NA		and the second s
2. Location		
street & number 686 Maple Avenue city or town Hartford state Connecticut code CT c	vicinity South Hartfor	rd
3. State/Federal Agency Certification		
this X nomination request for determine properties in the National Register of Historic Forth in 36 FR Part 60. In my opinion, the properties	Historic Preservation Act of 1986, as amended, I hereby nation of eligibility meets the documentation standards for Places and meets the procedural and professional requirements does not meet the National Regist significant nationally statewide X locally. (or registering ments set ter Criteria.
John W. Shannaham, Director, Co.	Date nnecticut Historical Commission	
State or Federal agency and bureau		
In my opinion, the property meets d sheet for additional comments)	loes not meet the National Register criteria. (See co.	ntinuation
Signature of commenting or other official	Date	
State or Federal agency and bureau		Perin saladare como accididada

USI/NPS NHHP Registration Form (Rev. 8-86)

Hartford Electric Light Company Maple Avenue Sub-Station

PROPERTY NAME United States Department of the Interior	Hartford, CT	National Register of Histo	Page 2 oric Places Registration Form
4. National Park Service Certification			
I hereby certify that this property is:			
entered in the National Register See continuation sheet.			
determined eligible for the			
National Register		And provided the second	
See continuation sheet.			
determined not eligible for the			
National Register		and the second s	
removed from the National Register		anticolorist an	
other (explain):	•		
(BUM)	war 8	11/00	
Signature of Keeper		Date of Action	
5. Classification			
Ownership of Property (Check as many boxes	as apply)		
<u>x</u> private			
public-local			
public-State			
public-Federal			
Category of Property (Check only one box)			
_x building(s) district			
site			
structure			
object			
Number of Resources within Property			
Contributing Noncontributing			
buildings			
sites			
structures			
objects			
1Total			

Number of contributing resources previously listed in the National Register ____NA

PROPERTY NAME United States Department of the Interior	Hartford, CT	Page 3 National Register of Historic Places Registration Form
6. Function or Use		
Historic Functions (Enter categories from i	instructions) Sub: power plant	
Current Functions (Enter categories from i Cat: VACANT		
7. Description		
Architectural Classification (Enter categori 20th-Century Revival (Classical Reviv		
Materials (Enter categories from instructio foundation <u>CONCRETE</u> roof <u>tar and gravel</u> walls <u>BRICK</u>		

PROPERTY NAME

United States Department of the Interior

National Register of Historic Places Registration Form

7. Description

The Hartford Electric Light Company (HELCO) Maple Avenue Sub-Station in Hartford, Connecticut, is a one-story buff brick building designed in the Neo-Classical Revival style by the city's architectural firm of Whiton & McMahon. (Photograph 5) A polygon approximately 40' x 60' in size, the building has an oblique front elevation (Figure 2) which parallels the direction of Maple Avenue, running diagonally through the street grid. (See map, Figure 1.)

Maple Avenue is one of the main traffic arteries extending from downtown through South Hartford, a section of the city that was largely developed at the turn of the 20th century as a street car suburb. The broad avenues are mixed commercial and residential, becoming more commercial with time, while the narrower cross streets are residential. Pursuant to this pattern, neighbors of the HELCO building are a restaurant and a food shop. (Photographs 1, 2)

The foundation of the sub-station is concrete, poured as *faux* gray granite with black flecks. Walls above are buff brick laid up in common bond. (Photograph 3) The five bays of the front elevation are divided by bold brick pilasters which stand on concrete molded bases and have papyrus-leaf capitals. (Photograph 9) The copper double door in the southernmost bay features a window in each leaf with classical-cross glazing, under an iron-and-glass marquise that retains the gold leaf number 8 from its original 686 street number. (Photograph 6) Each of the other four bays is filled with steel sash glazed with frosted wire glass in an asymmetric 3-over-3 pattern. The short three-pane upper sash pivot as awnings. (Photographs 5, 16) The pilasters support an entablature consisting of a concrete bed molding, brick frieze, brick dentil course, and concrete cornice, the whole surmounted by a stepped parapet with curvilinear top. The parapet carries incised lettering in a concrete panel which reads "H.E. LT. CO. / MAPLE AVE. SUB-STATION." (Photograph 4)

The south side elevation returns the features of the facade in nine bays (Photograph 7), including, near the rear, the door without the marquise (Photographs 10, 17). The parapet is plain. The roof behind the parapet is pitched down to front and back from a low central peak. Architectural details of capitals, frieze, and moldings from the front elevation are fully repeated along the south side elevation. (Photographs 8, 9) North side and rear elevations are plain. (Photographs 2, 10)

Interior space, now empty, is divided into bays by three partial floor-to-ceiling brick partitions. (Figure 2) Floor and ceiling are concrete. The front area is not divided. (Photograph 11) Brickwork is nicely detailed with corbeling at the top of a partition. (Photographs 12, 13) Some partitions continue to be lined by low brick space dividers which formerly housed electrical equipment. (Photograph 14) Steel I-beam structural members are visible in the ceiling. (Photograph 15)

The function of the HELCO Maple Avenue Sub-Station was to act as a "feeder," that is, to receive electricity in high voltage (11,000 volts) from a generating station and feed it in low voltage (5 volts) to transformers scattered throughout South Hartford. To help perform this feeder task, the cubbyholes along the interior's demising partitions were filled with large circuit breakers with other switches on the walls above. The building also contained back-up batteries and a fire-suppression system. Today, electricity at 23,000 volts goes directly to the neighborhood transformers, rendering the "feeder" function of the sub-station obsolete.

USI/NPS NHHP Registration Form (Rev. 8-86) Hartford Electric Light Company Maple Avenue Sub-Station

PROPERTY NAME United States Department of the Interior	Hartford, CT Page 5 National Register of Historic Places Registration Form
8. Statement of Significance	
Applicable National Register Criteria (Mark "x" listing)	in one or more boxes for the criteria qualifying the property for National Register
	with events that have made a significant oad patterns of our history.
B Property is associated our past.	with the lives of persons significant in
represents the work of	e distinctive characteristics of a type, period, or method of construction or of a master, or possesses high artistic values, or represents a significant and whose components lack individual distinction.
D Property has yielded,	or is likely to yield information important in prehistory or history.
Criteria Considerations (Mark "X" in all the boxe A owned by a religious institution or a B removed from its original location. C a birthplace or a grave. D a cemetery. E a reconstructed building, object, or F a commemorative property. G less than 50 years of age or achieve	structure.
Areas of Significance (Enter categories from inst	ructions)
ARCHITECTURE	
Period of Significance 1926 -1950	
Significant Date 1926	
Significant Person (Complete if Criterion B is ma	arked above) <u>NA</u>
Cultural Affiliation <u>NA</u>	
Architect/Builder Whiton & McM	<u>lahon</u> .

PROPERTY NAME
United States Department of the Interior

National Register of Historic Places Registration Form

8. Significance

Summary

The Hartford Electric Light Company (HELCO) Maple Avenue Sub-Station is a well-preserved Neo-Classical Revival building which played an important role in the growth of service provided by the area's major electrical utility to the South Side of the city. It is a good example of the workmanlike and thoroughly eclectic architectural practice carried on early in the 20th century by the partnership of Frank W. Whiton (1872-1966) and John J. McMahon (1875-1958).

History

Formation of the Hartford Electric Light Company in 1881¹ was spurred by the example set at the Willimantic Linen Company² in Windham, Connecticut, which illuminated its new mill completed in 1880 with arc lighting. Arc lighting is the technique of creating light when a current passes between two incandescent electrodes surrounded by gas. Arc lights were brought from Willimantic to illuminate the 1879 anniversary celebration at the Connecticut State Capitol of the Civil War battle at Antietam, Maryland.³

After being organized to exploit the new technology of electricity, Hartford Electric Light Company from the first pursued a program of growth. Power stations on rivers at the outlying locations of Rainbow⁴ and Tariffville⁵ were purchased in the 1890s. An aggressive and successful effort was made to convert industry to electric power, an early example being Billings & Spencer's drop forging plant. Development of the household domestic market soon followed, as cooking, refrigeration, and heating in the home changed over to electricity.

The post-World War I years were an era of growth and development for the Hartford Electric Light Company. The generating plant at Dutch Point in Hartford was followed by construction of the much larger South Meadows facility, which was brought on line to increase the supply of electricity needed for distribution through feeders such as the Maple Avenue Sub-Station. The company also increased its geographical presence by acquiring the Connecticut Power Company in March 1920 and by supplying power to others, such as the 5,000 kilowatts delivered by HELCO to Connecticut Light & Power Company (CL&P). (Figure 3) Power lines were extended and interchanges between the companies were created statewide and beyond, coordinated in 1925 by the Connecticut Valley Power Exchange.

Corporate consolidation followed. In 1957 HELCO merged with the Connecticut Power Company. The years 1965-1966 saw the affiliation of HELCO, serving 45 cities and towns, and CL&P, serving 119 Connecticut communities, with Western Massachusetts Electric Company to form Northeast Utilities, one of the 20 largest public utilities in the country. In 1967 the Holyoke [Massachusetts] Water Power Company joined the group. The first important action of Northeast Utilities was to construct the Millstone nuclear power plant at Waterford, Connecticut.

¹Not to be confused with the 1887 formation of the Hartford Light & Power Company, which was absorbed by the Hartford Electric Light Company in 1901.

²The president of Willimantic Linen Company was A.C. Dunham. At the time of the 1957 merger of HELCO and the Connecticut Power Company, the president of the latter was A.C. Dunham's grandson, A. Dunham Barney.

³The occasion was Battle Flag Day, the day on which the display of Connecticut's Civil War battle flags was inaugurated in the Capitol, where the collection continues to the present time.

⁴Near Windsor.

⁵Near Simsbury.

PROPERTY NAME
United States Department of the Interior

Page 7

National Register of Historic Places Registration Form

The 1920 Sanborn Atlas of South Hartford shows the vacant parcel at 686 Maple Avenue flanked by vacant parcels and then buildings, as at present. Across the street, the west side of Maple Avenue from Kenneth Street to Mountford Street is vacant, while on Kenneth Street the north side is built up with frame houses and the south side is subdivided but the parcels are vacant. These conditions reflected the new construction in the neighborhood that was under way. The Hartford Electric Light Company bought the parcel at 686 Maple Avenue in May 1925, for \$750, in timely recognition of the area's burgeoning growth.

Development that was encouraged earlier in the century by new trolley lines continued in the prosperous twenties, and beyond. The Maple Avenue Sub-Station provided electric power essential to the neighborhood's continuing growth.

Architecture

The HELCO Maple Avenue Sub-Station is significant architecturally because it is a well-preserved example of the early-20th-century's Neo-Classical Revival style executed in an industrial building. The character-defining features of the front and south side elevations are typical of the carefully detailed eclectic work of the Hartford architectural firm of Whiton & McMahon.

While the size and shape of the building are unremarkable, the range of pilasters along the front and side elevations immediately establishes a sense of classical design, as though they were arcades. The materials used, brick and concrete, the latter as *faux* granite, are economical but display fine workmanship in the moldings of the pilaster bases and leaf pattern of the pilaster capitals. The brick walls demonstrate fine craftsmanship by the way they are laid up using deep joints struck with a pleasing texture. (Photograph 8) The soldier courses which connect the bases and form the window sills and lintels are without classical precedent, but are appropriately scaled. The capitals are rationalized in that they are the leaf pattern only, without other details. By the same token, the entablature supported by the pilasters is incomplete, without architrave, consisting only of a frieze, while the cornice is reduced to the bare minimum of dentil course and crown molding. Nevertheless, the overall effect is classical, unified, and well-proportioned.

In contrast to the spirit of economy which apparently guided the choice of principal building materials, the two sets of double doors are paneled copper, an expensive metal. The classical crosses in the upper sections of the doors are further demonstration of the decision to treat the entrances with extra care. Two other building components, the marquise and the windows, are signs of the times. The marquise is quite elegant in shape and glazing, with the enrichment of gilt street number. The feature is found over the front doors of many contemporary apartment houses and other buildings, making the sub-station visually suitable to the residential neighborhood in which it was built. The industrial steel sash have the frosted wire-glass glazing and awning configuration popular for industrial buildings at the time.

The stepped parapet of the front elevation is also a design component seen frequently in contemporary apartment houses. A building type in Hartford at the time was the Neo-Classical Revival three- or four-story brick apartment house with front elevation faced in yellow brick. The buildings are known locally as "Yellow Bricks," successors to the even more popular ubiquitous Hartford "Perfect Six." Many Yellow Bricks are entered under marquises and parapets similar to those of the sub-station.

The fact that the south side elevation of the sub-station is fully articulated but the north side elevation is not is unexplained. Conjecture suggests that the architects knew the adjoining south lot would continue vacant, but since it was under separate ownership the conjecture is scarcely satisfactory. As it worked out, the lots on both sides have remained vacant and no explanation for the difference in treatment of the two side elevations is known.

Frank Warren Whiton (1872-1966) was born in East Hartford, Connecticut. During the first two decades of his career, he worked for a series of well-known Hartford architects, including Melvin H. Hapgood, John J. Dwyer, William C. Brocklesby.

⁶The Perfect Six is a three-story brick late-Italianate-style building with two apartments on each floor, double bow front, and heavy overhanging bracketed sheet-metal cornice. There are multi-hundred examples in Hartford.

PROPERTY NAME
United States Department of the Interior

Page 8
National Register of Historic Places Registration Form

Isaac A. Allen, Jr., and Albert W. Scoville. The next two decades were spent in partnership with McMahon, followed by five years in his own office, and 13 years with the city engineer. He then, at age 80, resumed individual listing as an architect in the city directory.

John J. McMahon (1875-1958) was born at the corner of Front and Talcott Streets in Hartford. In 1902 he joined the office of John J. Dwyer as a draftsman, being taken into the partnership of Dwyer & McMahon in 1906. Upon Dwyer's death in 1911, McMahon entered into partnership with Whiton, his fellow worker in the office. After that partnership was dissolved in 1932, McMahon resumed his own practice.⁷

The firm of Whiton & McMahon carried on an active practice that specialized in churches, schools, and public buildings. Their work included the following commissions:

Holy Trinity Church, Capitol Avenue, 1911 Y.M.C.A. Boys Building, Pearl Street, 1912 Pope Park Bath House, 1913 St. Peter's School, Main Street, 1913 Alfred E. Burr School, Wethersfield Avenue, 1914-20 Washington Street School addition, 1918 Wilson Street School addition, 1921 Clarence A. Barbour School, Tower Avenue, 1924 St. Augustine Rectory, Campfield Avenue, 1924 J. Kinsella School, Charter Oak Avenue, 1925 St. Justin's Church, Blue Hills Avenue, 1926-1933 St. Augustine School, Clifford Street, 1927 Dr. Joseph A. Naylor School, Franklin Avenue, 1927-29 Corning Building, Asylum Street, 1928-29 Cornelius A. Moylan School, Hillside Avenue, 1929 Canaan, St. Joseph's Church, ca. 1932 New Haven, St. Brendan's Church, 1920s

⁷ McMahon's office (downstairs) and residence (upstairs) were at 187 Barker Street, just around the corner from the HELCO Sub-Station. After his death, McMahon's daughter continued to live upstairs, but did not disturb the first floor. McMahon's professional career, based upon his in-place office materials, became the subject of a term paper for a Trinity graduate student in 1994. See Bibliography.

___Other State agency ___Federal agency Local government
University

Name of repositories: _____

__Other

USI/NPS NHHP Registration Form (Rev. 8-86)

Hartford Electric Light Company Maple Avenue Sub-Station

PROPERTY NAME United States Department of the Interior	Hartford, CT	Page 9 National Register of Historic Places Registration Form
9. Major Bibliographical References		
"Bringing You Electricity." Hartford: Hartford Ele	etric Light Company public r	elations leaflet, 1970s.
Duffy, Joe. "Architect offered student a door to cit	ty's past," The Hartford Cour	ant, March 1, 1995, B7:1.
Hellenga, Barbara. "John J. McMahon (1875-1958	s)," term paper for American	Studies 811, Trinity College, 1994.
Kummer, Merle, ed. <i>Hartford Architecture</i> , <i>Volum</i> Conservancy, 1980, p. 151.	ne Two: South Neighborhood.	s. Hartford: Hartford Architecture
Hartford Assessor's field card.		
The Hartford Electric Light Company, 1882-1929. publication with tip-in illustrations.	Hartford: Hartford Electric	Light Company, 1929. Company
Hartford Land Records, volume 579, page 525-526 Company.	5, May 26, 1925. Estate of C	hris Sonney to Hartford Electric Light
Historical Review - The Hartford Electric Light Co	ompany, 1881-1976. 75th an	niversary publication.
Ransom, David F. "Biographical Dictionary of Ha 73, 107, 159.	artford Architects," Connection	cut Historical Society Bulletin 54(1989)1-2:
Sanborn Atlas of Hartford and West Hartford, Con	nnecticut. New York: Sanbor	rn Map Company, 1920, Plate 10.
Sirois, Wayne, 27-year maintenance worker at Hart Interview, February 1, 2000.	tford Electric Light Company	(HELCO) Maple Avenue Sub-Station.
Weaver, Glenn. The Hartford Electric Light Comp	oany. Hartford: 1969.	
Previous documentation on file (NPS) preliminary determination of individual listing (requested. previously listed in the National Register previously determined eligible by the National I designated a National Historic Landmark recorded by Historic American Buildings Surverecorded by Historic American Engineering Re	Register	•
Primary Location of Additional DataState Historic Preservation Office		

OMB Form 10-900

USI/NPS NHHP Registration Form (Rev. 8-86)

OMB 1024-0018

Hartford Electric Light Company Maple Avenue Sub-Station

PROPERTY NAME United States Department of the Interior	Page 10 National Register of Historic Places Registration Form
10. Geographical Data	
Acreage of Property 0.19	
UTM References	
Zone Easting Northing A 18 4623430 692700	
Verbal Boundary Description	
The boundary is shown on Metropolitan District Commission Records, volume 579 page 525.	Map No. 63 (Figure 1), as described at Hartford Land
Boundary Justification	
The boundary is the boundary of the parcel since it was purch	ased by Hartford Electric Light Company in 1925.
11. Form Prepared By	
name/title David F. Ransom, reviewed by John F.A. Herzan, National	Register Coordinator
organization Architectural Historian date date	March 2000 .
street & number 83 Avery Heights telepho	one <u>860 953-8626</u> .
city or town Hartford state	CT zip code <u>06106</u>

Paperwork Reduction Act Statement: This information is being collected for applications to the National Register of Historic Places to nominate properties for listing or determine eligibility for listing, to list properties, and to amend existing listings. Response to this request is required to obtain a benefit in accordance with the National Historic Preservation Act, as amended (16 U.S.C. 470 et seq). Estimated Burden Statement: Public reporting burden for this form is estimated to average 18.1 hours per response including the time for reviewing instructions, gathering and maintaining data, and completing and reviewing the form. Direct comments regarding this burden estimate or any aspect of this form to the Chief, Administrative Services Division, National Park Service, P.O. Box 37127, Washington, DC 0013-7127; and the Office of Management and Budget, Paperwork Reductions Project (1024-0018), Washington, DC 20503.

PROPERTY NAME

Hartford, CT

Page 11

United States Department of the Interior

National Register of Historic Places Registration Form

List of Photographs

Photographs were taken on February 1 and February 4, 2000, by David F. Ransom. Negatives are on file at the Connecticut Historical Commission. Photographs are keyed on Figure 2.

Photograph 1

Streetscape

View northeast

Photograph 2

Streetscape

View southeast

Photograph 3

View southeast

Photograph 4

Front parapet

View east

Photograph 5

View northeast

Photograph 6

Front entrance

View southeast

Photograph 7

South elevation

View northeast

Photograph 8

Detail of Photograph 7

Photograph 9

Detail of Photograph 8

Photograph 10

Southeast corner

View northwest

Photograph 11

Front of building

View southwest

Photograph 12

South aisle

View east, toward rear

Photograph 13

Detail of Photograph 12

OMB Form 10-900

USI/NPS NHHP Registration Form (Rev. 8-86)

OMB 1024-0018

Hartford Electric Light Company Maple Avenue Sub-Station

PROPERTY NAME

Hartford, CT

Page 12

United States Department of the Interior

National Register of Historic Places Registration Form

Photograph 14
Switching locations
View northwest

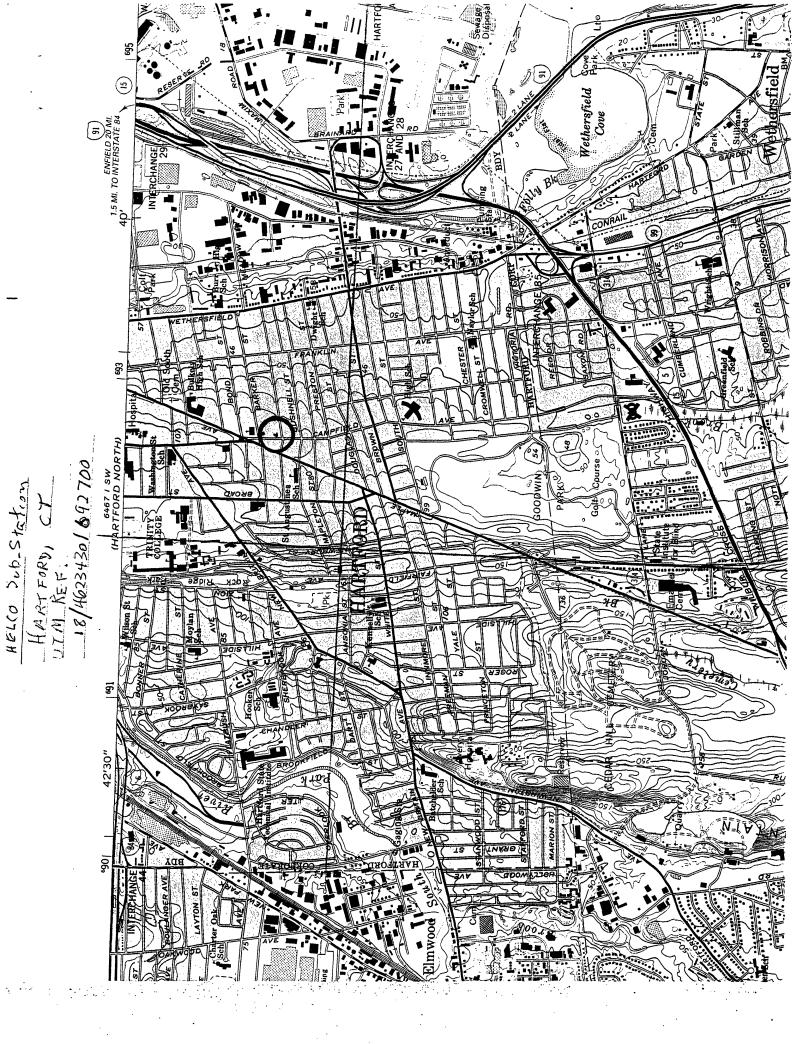
Photograph 15
South aisle
View west, toward front

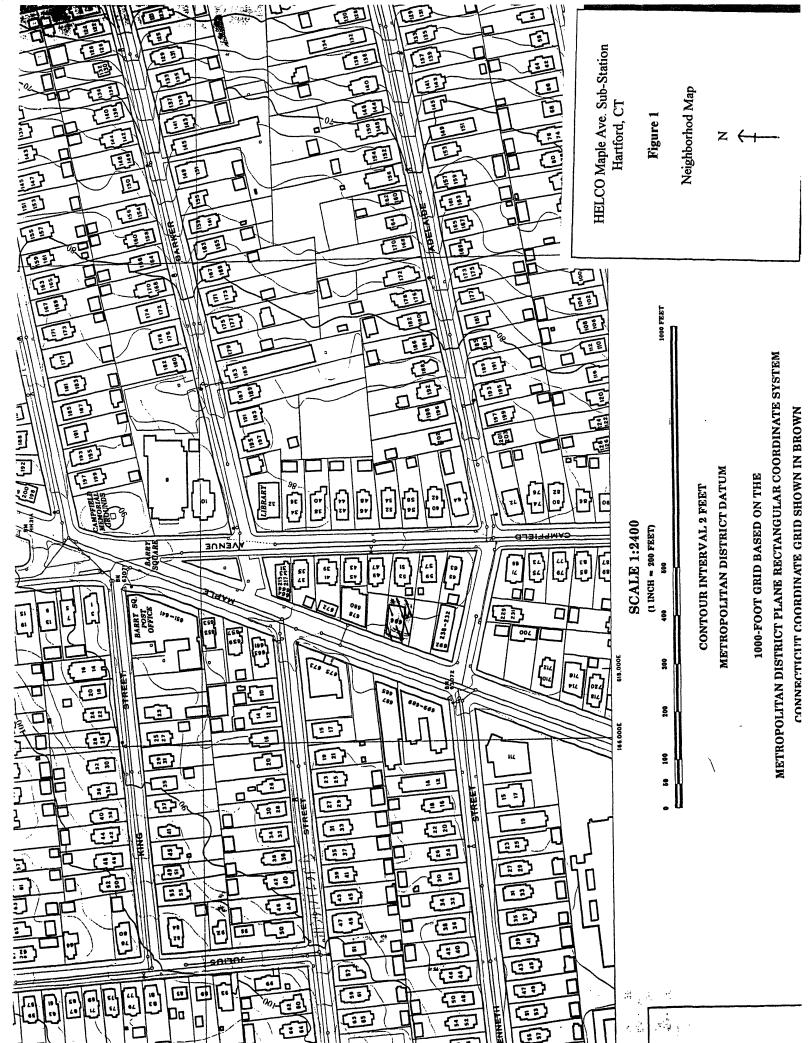
Photograph 16
Window in south wall, typical
View southwest

Photograph 17 Interior of rear door View south

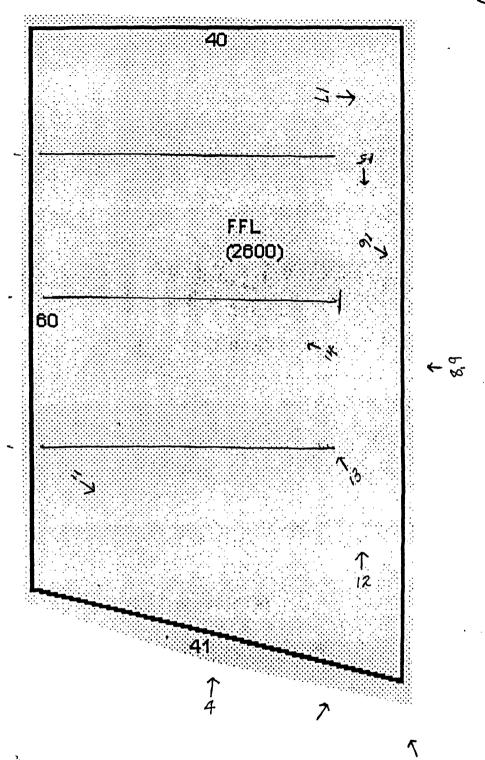
List of Figures

- Figure 1. Hartford Map No. 63, Metropolitan District Commission, drawn at scale of 1" = 200'
- Figure 2. Ground plan and photograph key
- Figure 3. Map of areas served by the Hartford Electric Light Company.









HELCO Maple Ave. Sub-Station Hartford, CT

Figure 2

Ground Plan and Photo Key

N **←**

10

3

